



### THIS MAP WAS COMPILED BY:

#### **CITY MAPS**

**Development Information and GIS** 

Tel: +27 21 487 2711 Fax: +27 21 487 2821 city.maps@capetown.gov.za

- Business names, economic activity and contact details were collected through primary data collection. Business contact details were verified directly from
- In the event that the name or economic activity of a business could not be identified during primary data collection and it does not have an active website or contact details available to confirm business details, it has been listed as unattainable.




KRAAIFONTEIN **INDUSTRIA** 





For more information on this industrial area contact: Economic.Research@capetown.gov.za

Produced by Enterprise and Investment and Organisational, Policy and Planning Departments: Directorate of the Mayor



# Kraaifontein Industria | 2017

Making progress possible. Together.

# **KRAAIFONTEIN INDUSTRIA**

or more information contact: Economic.Research@capetown.gov.za



## **KRAAIFONTEIN INDUSTRIA AT A GLANCE**

# **TREND IN ECONOMIC ACTIVITY BETWEEN 2014 AND 2016**

Located alongside the N1 national highway, the Kraaifontein Industrial area is accessible for any transportation means according to E-camp. This relatively small industrial node is home to companies such as Volvo, Scania and Barloworld Logistics.

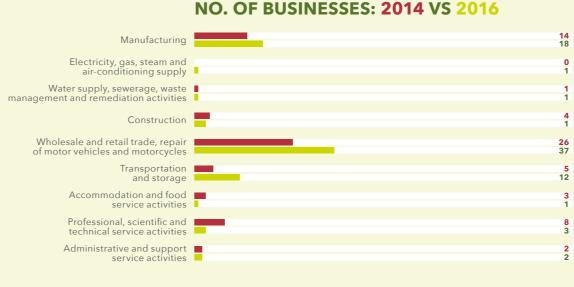
The Kraaifontein Industria area is mapped across 90 land parcels, of which 80% of the land parcels are occupied by economic activities, while the remaining 20% is vacant land and building parcels, wetland, drains and road reserves that are economically inactive.

The 72 land parcels referred to above host approximately 90 businesses, 76 that could be identified and 14 that could not.

90 LAND PARCELS

90 BUSINESSES





Industrial area boundaries are subject to change over time so caution must be exercised in interpreting increases or decreases in the number of businesses per sector over the period.

Construction

DECREASED BY 3

#### INCREASED BY 11

Wholesale and retail trade; repair of motor vehicles and motorcycles

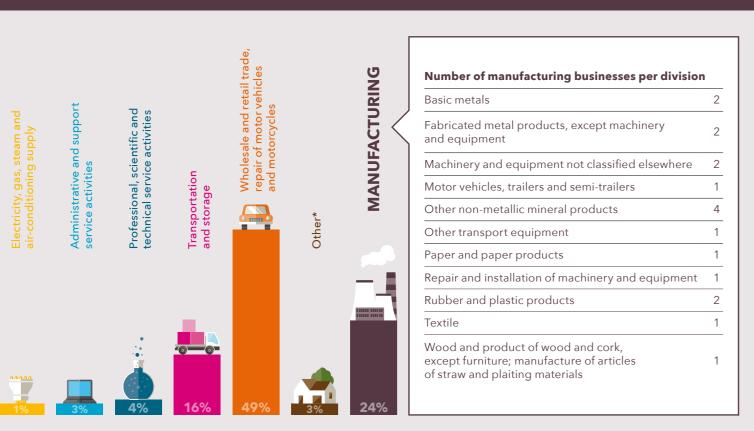
#### INCREASED BY 7

Transportation and storage

Professional, scientific and technical service activities

DECREASED BY 5

#### **ECONOMIC ACTIVITY OF BUSINESSES**



#### **PROPERTIES AVAILABLE**

VACANT LAND PARCELS

VACANT BUILDINGS

Y

RANGE OF SQM LAND:

199 000 m<sup>2</sup> - 244 000 m<sup>2</sup>

RANGE OF SQM LAND\*:

8 000 m<sup>2</sup> - 11 000 m<sup>2</sup>

LAND PARCEL SIZE RANGE:

6 2 1 1 1

LAND PARCEL SIZE RANGE:



● 0 - 4 999 m² ● 5 000 - 9 999 m² ● 10 000 - 49 999 m² ● 50 000 - 99 000 m² ● 100 000+ m²

\*Accommodation and food service activities; Construction; Water supply, sewerage, waste management and remediation activities